





A monthly, national water monitoring service, covering the whole of South Africa (and beyond).





A monthly, national water monitoring service, covering the whole of South Africa (and beyond).

Based on fully automated, cloud-based remote sensing technologies.





Benefits:

- accurate, reliable, repeatable data service
- remote monitoring (no fieldwork costs)





Benefits:

- accurate, reliable, repeatable data service
- remote monitoring (no fieldwork costs)

Uses:

- water use compliance monitoring & licensing
- water security assessments
- water resource management
- ecosystem health monitoring



Product Summary:

Technical spin-off from automated land-cover mapping activities

- Technical spin-off from automated land-cover mapping activities
- Operational, regular and repeatable service (not research)

- Technical spin-off from automated land-cover mapping activities
- Operational, regular and repeatable service (not research)
- Uses cloud-based technologies and advanced machine learning



Summary:

- Technical spin-off from automated land-cover mapping activities
- Operational, regular and repeatable service (not research)
- Uses cloud-based technologies and advanced machine learning
- Monthly updates of surface water extent across South Africa



- Technical spin-off from automated land-cover mapping activities
- Operational, regular and repeatable service (not research)
- Uses cloud-based technologies and advanced machine learning
- Monthly updates of surface water extent across South Africa
- All water features > 0.25 ha mapped and identified



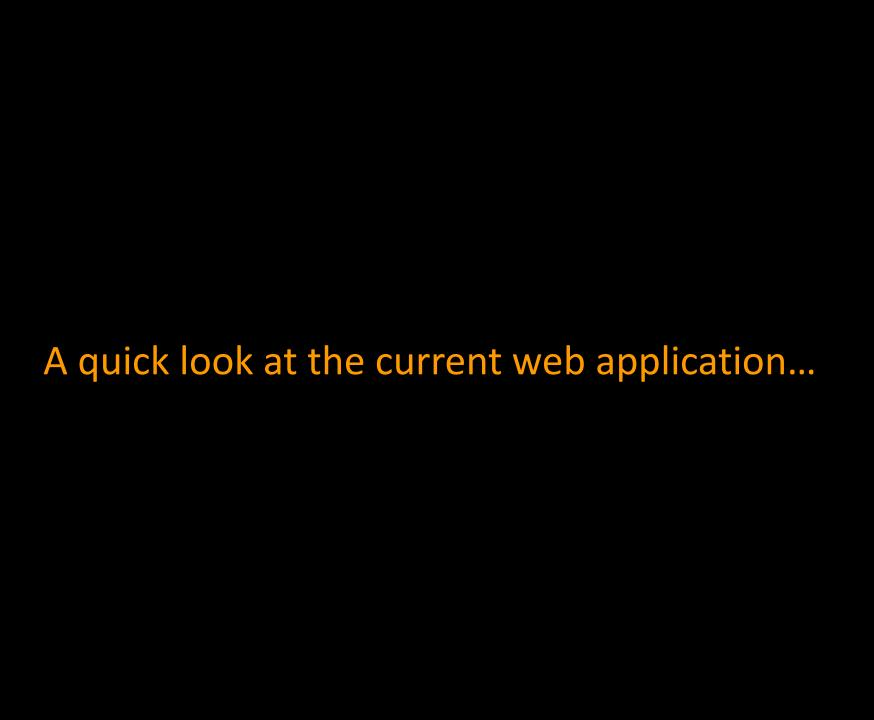
- Technical spin-off from automated land-cover mapping activities
- Operational, regular and repeatable service (not research)
- Uses cloud-based technologies and advanced machine learning
- Monthly updates of surface water extent across South Africa
- All water features > 0.25 ha mapped and identified
- Time-series trend analysis and reporting

- Technical spin-off from automated land-cover mapping activities
- Operational, regular and repeatable service (not research)
- Uses cloud-based technologies and advanced machine learning
- Monthly updates of surface water extent across South Africa
- All water features > 0.25 ha mapped and identified
- Time-series trend analysis and reporting
- Easy expansion across SADC (cross-border catchments)

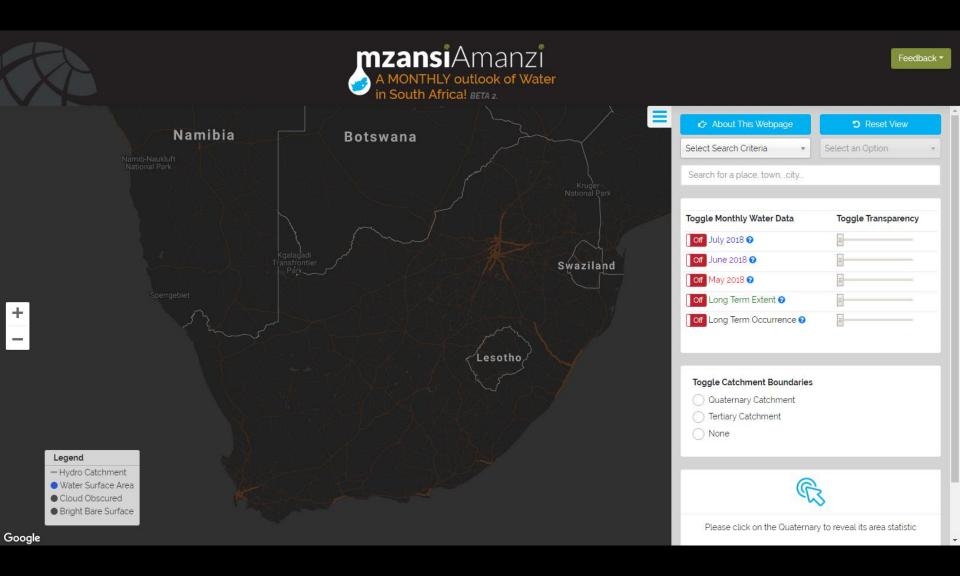


- Technical spin-off from automated land-cover mapping activities
- Operational, regular and repeatable service (not research)
- Uses cloud-based technologies and advanced machine learning
- Monthly updates of surface water extent across South Africa
- All water features > 0.25 ha mapped and identified
- Time-series trend analysis and reporting
- Easy expansion across SADC (cross-border catchments)
- Public access website, future subscription data downloads

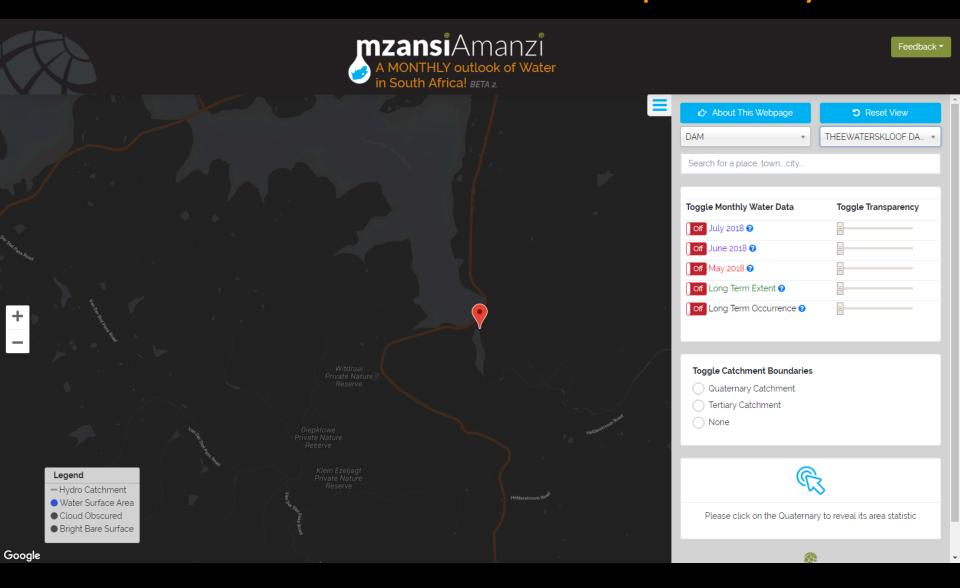




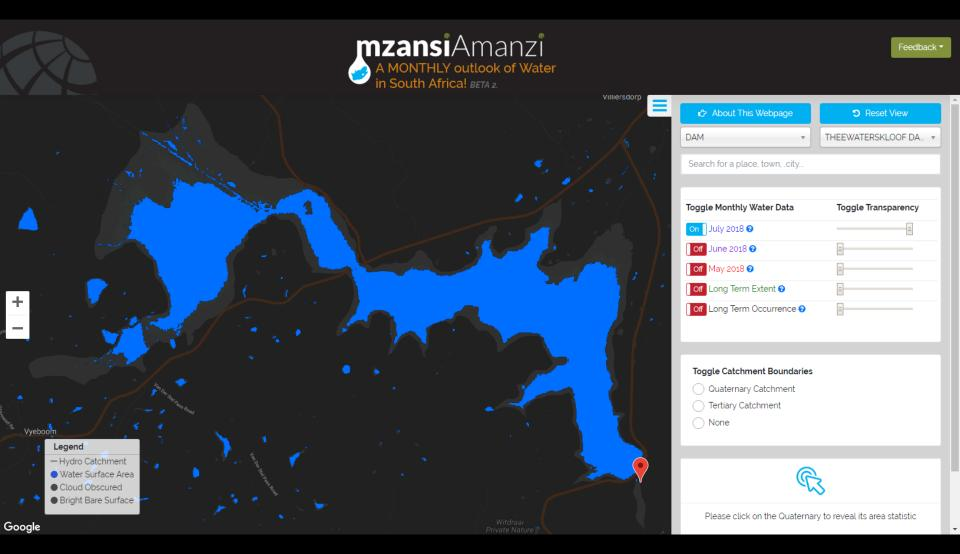
Landing Page



Quick search tool for dam name or quaternary ID

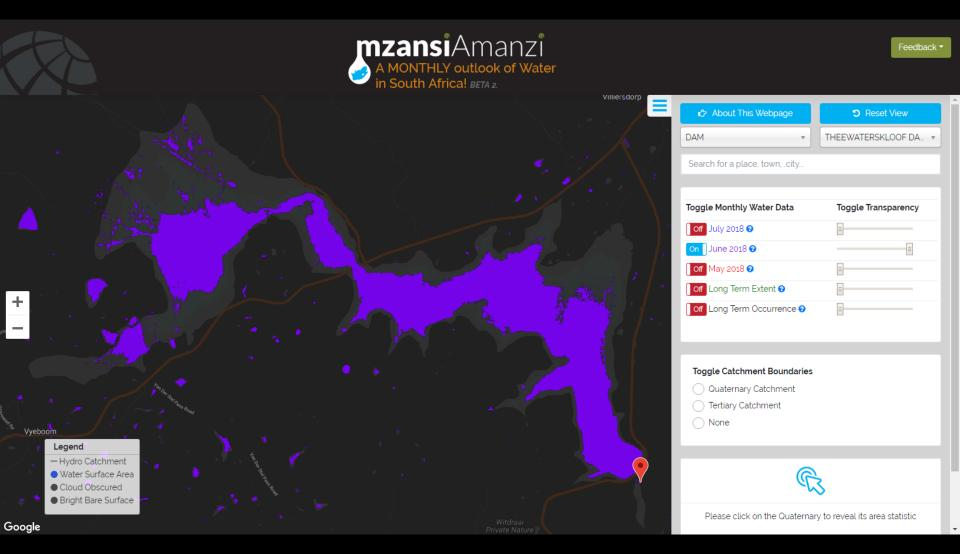


Theewaterskloof Dam: CURRENT month water



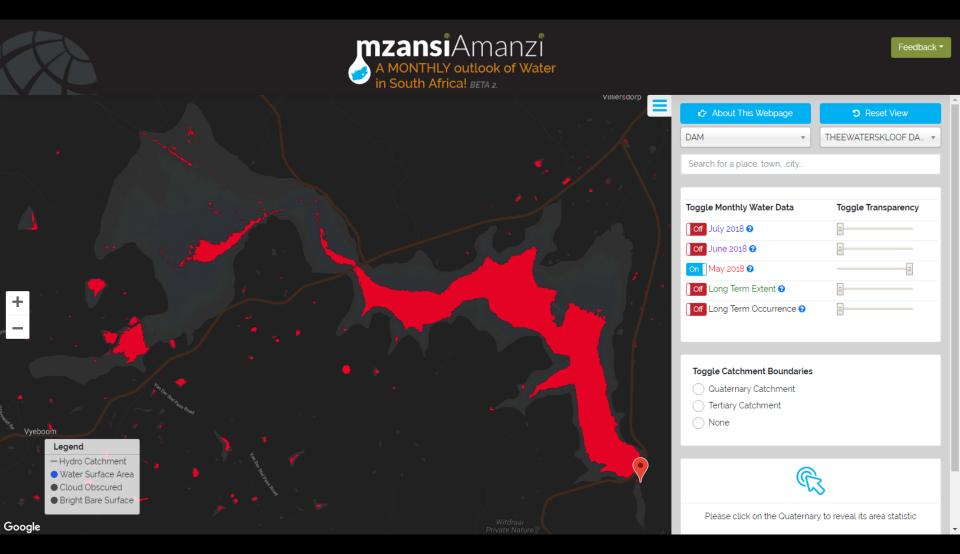
(July 2018)

Theewaterskloof Dam: PREVIOUS month water



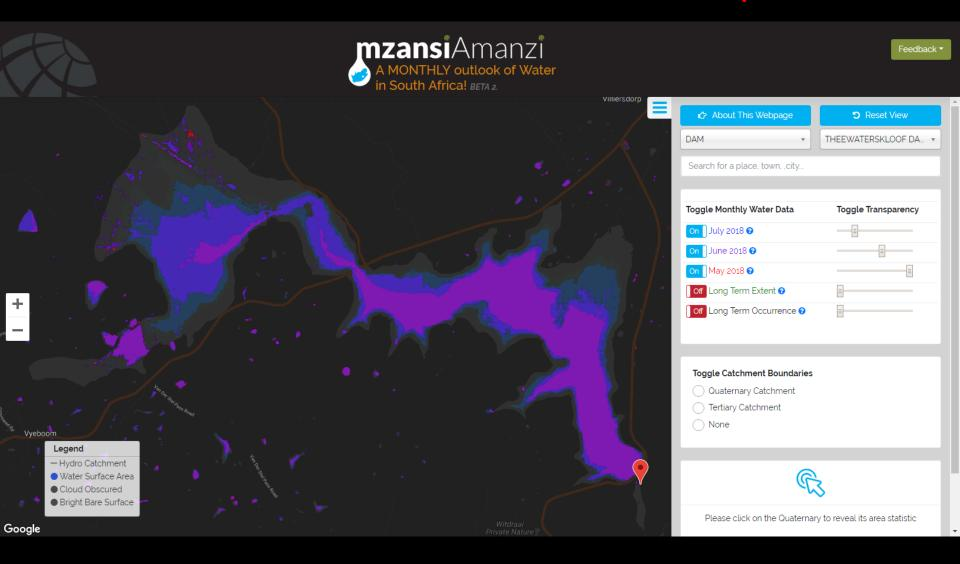
(June 2018)

Theewaterskloof Dam: PRE-PREVIOUS month water

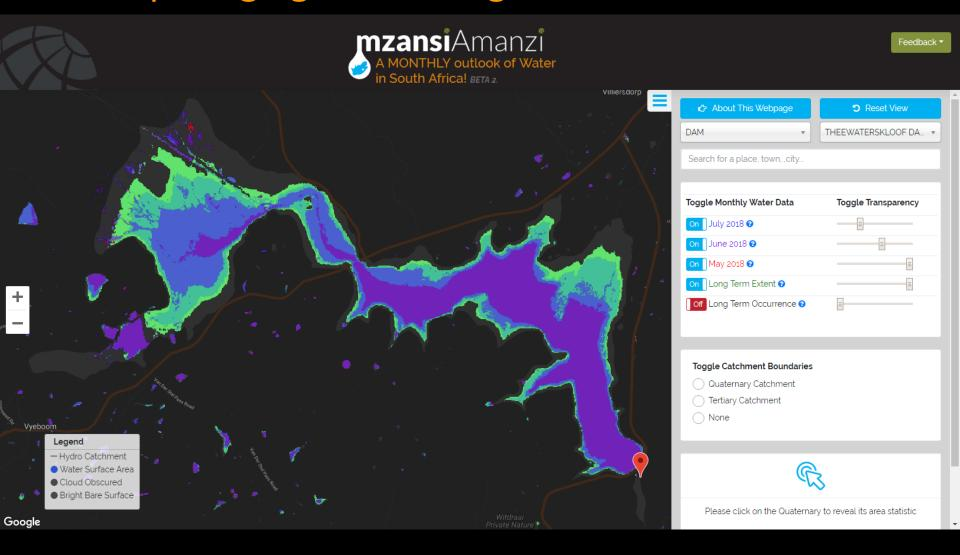


(May 2018)

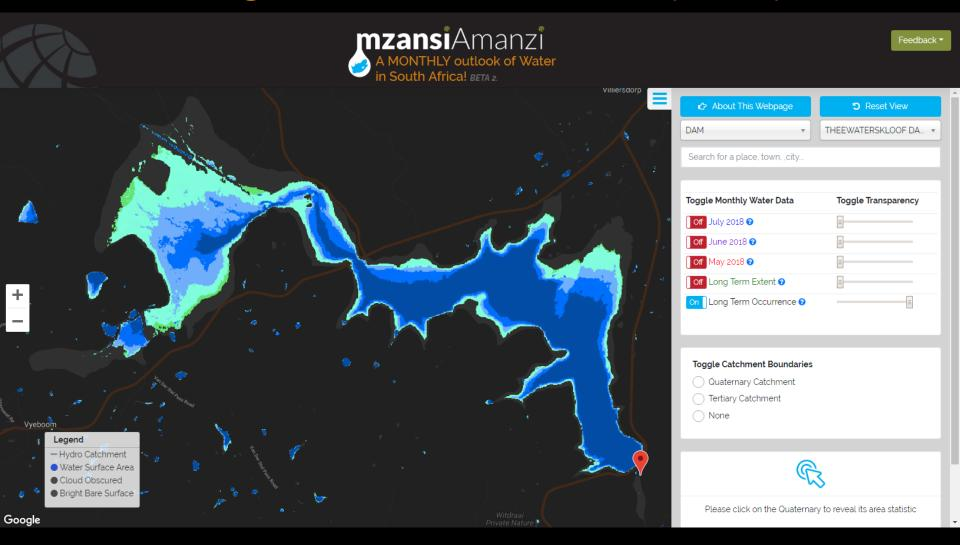
Theewaterskloof Dam: 3 months comparison



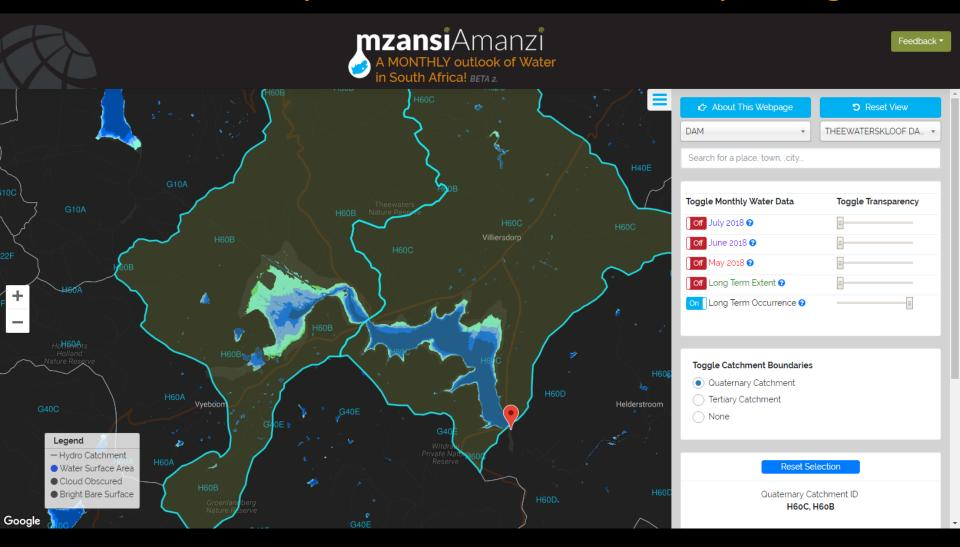
Comparing against a long-term recorded extent



Long-term water occurence (index)

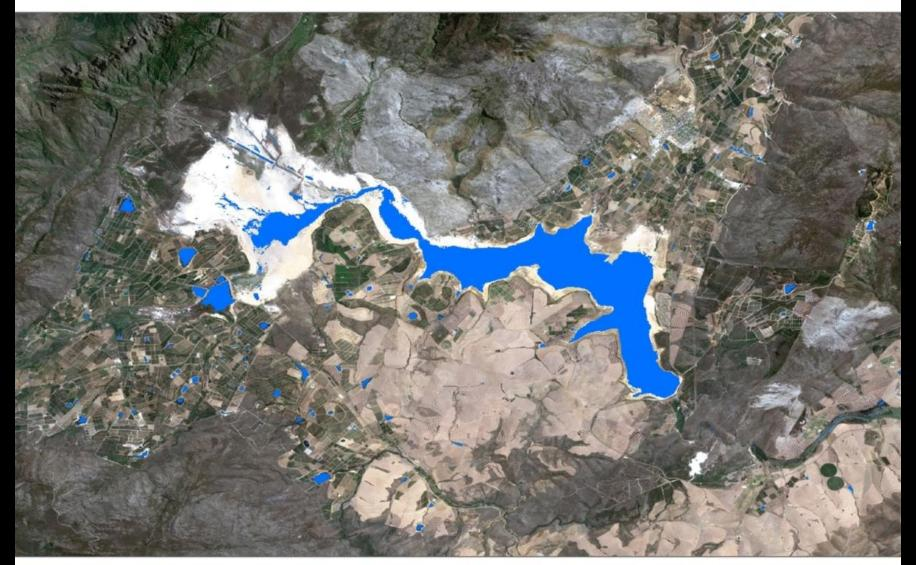


Quaternary catchment trends & reporting




During Western Cape's Water Crisis Period

AUGUST 2017 SEPTEMBER 2017 OCTOBER 2017 NOVEMBER 2017 DECEMBER 2017 JANUARY 2018



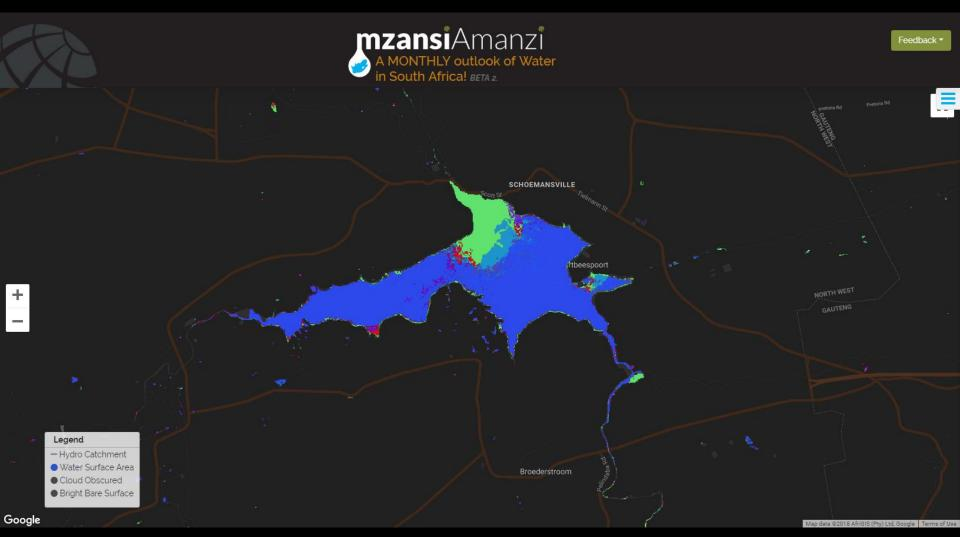
Some other regional examples in southern Africa

Chrissiemeer Pans, Mpumalanga



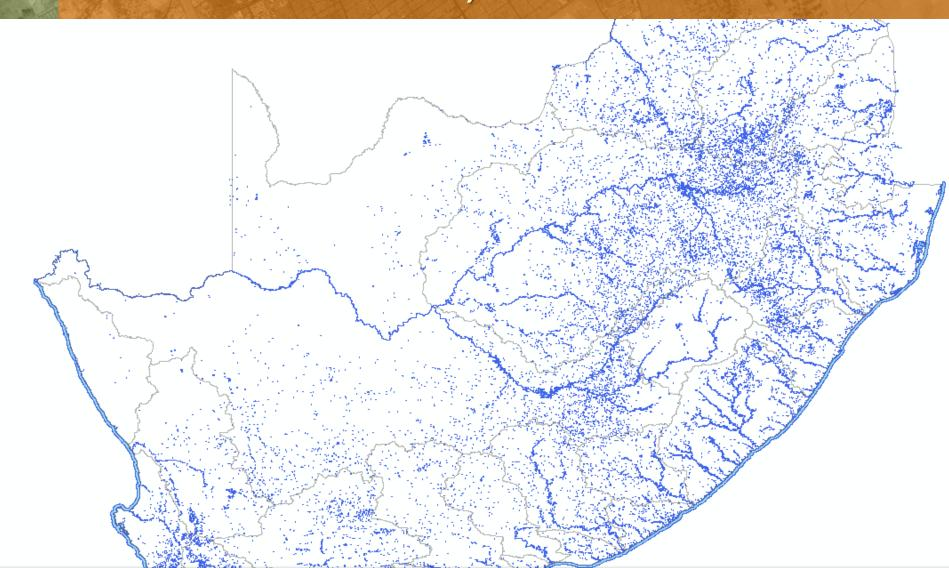
Long-term occurrence shows drought resilience

Hartbeesport Dam



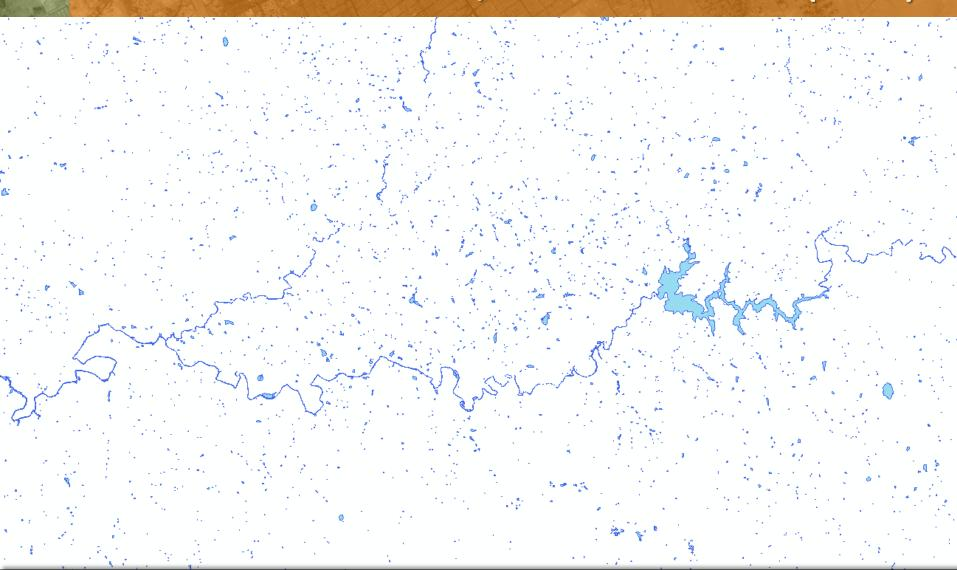
3 months movement of water hyacinth 'islands'

GIS shape file extraction of combined surface water areas across South Africa, 01-2016 to 03-2018.



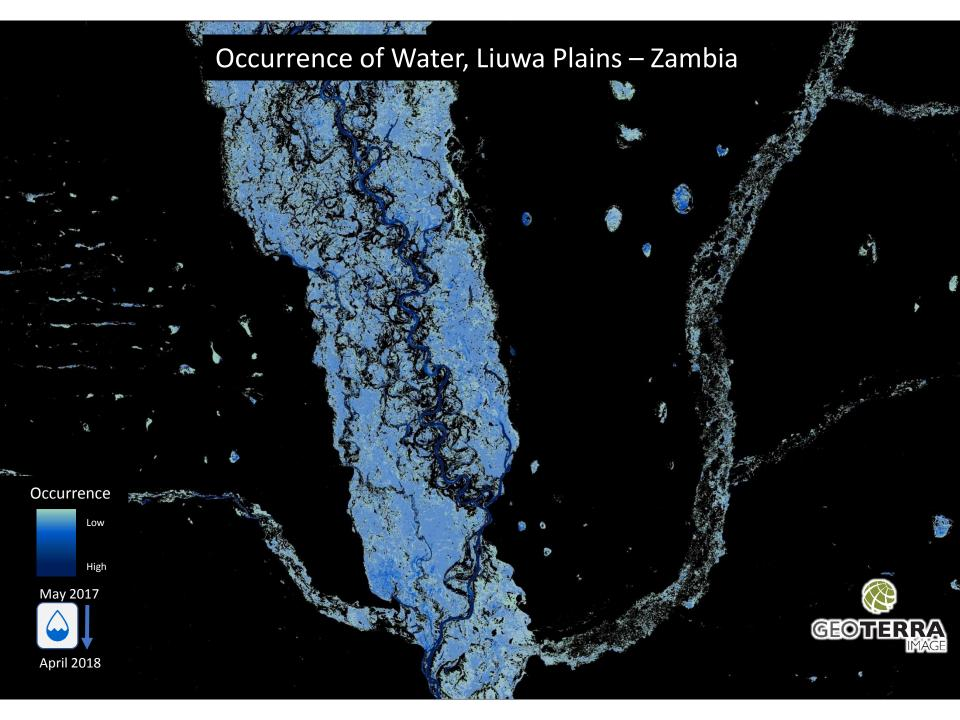



GIS shape file extraction of combined surface water areas across South Africa, 01-2016 to 03-2018 (detail).












Comparing GTI Water Classification to Hi-Res Google Imagery

May 2017 to April 2018

April 2016



Water Occurrence Multi-temporal Google Earth Imagery
Single Snapshot



Mzansi Amanzi: the next steps





Mzansi Amanzi: the future

Additional monthly reporting content:

Individual water volume estimates for all significant dams





Mzansi Amanzi: the future

Additional monthly reporting content:

- Individual water volume estimates for all significant dams
- Water volume estimates for each quaternary catchment





Mzansi Amanzi: the future

Additional monthly reporting content:

- Individual water volume estimates for all significant dams
- Water volume estimates for each quaternary catchment
- **Future predictive flow and volume estimates**



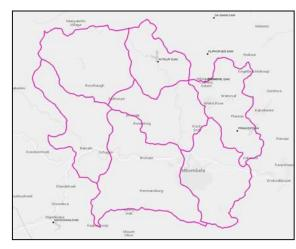


Mzansi Amanzi : Sample datasets

Monthly water data: Jan 2016 - May 2018







Breede (Theewaterskloof)

Umgeni (Midmar / Albert Falls)

Mbombela (Nelspruit Surrounds)

H40 E,L, H60 B,C, H10 K

U20 B,C,D,E,F, V20 D,E,F

X22 B,C,D,E,F,H,J

Raster TIFF file formats, 2 x information classes (water[1] & cloud obscured[2]), Geographic coordinates



Mzansi Amanzi: thank you!

https://www.water-southafrica.co.za

